

CARBON COUNTY WYOMING

GET YOUR WEST ON

Visit Carbon County WY

Easy Access from Interstate 80 Beautiful Scenic Drives

Attractions

Natural Mineral Hot Springs Pools Historic Wyoming Frontier Prison 10+ Unique Western Museums 5 Historic Walking Tours Abundance of Wildlife Outdoor Adventures Local Events Rodeos

WYOMINGCARBONCOUNTY.COM



RAWLINS WALKING TRAILS & TOURS


Enjoy 5 walking trails and tours that tell the story of Rawlins and the West through art murals and historic sites.

#2 Rawlins Interpretive Trail

1.3 miles, one-way - (dashed light blue line)

Walk from Rawlins Springs to the Wyoming Frontier Prison grounds. Highlights include several interpretive signs throughout downtown Rawlins and the community.

1 Rawlins Spring, Merrel Hill, 1 Wyoming Frontier Prison 500 W Walnut St. (On walking



SE Corner of 4th & Buffalo St.

NW Corner of 3rd & Cedar St.

19 City Hall

Building

220 4th St.

Perris Hotel

23 Blake House

Wyoming

Frontier

Prison

MAPLE

WEFAL

CEDAR

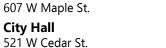
221 W Cedar St.

221 W. Cedar St.

24 Strand Theatre

2 First National Bank

22 Highway 30 Garages



Murray St.

VALNUT ST

HUGUS ST

To Casper (114 miles)

287

Rawlins Family

Recreation

Center

Carbon Count Fair Grounds

CEDAR ST.

71

Memorial Spor

ť.

Complex

Union Pacific Railroad

EXIT

214

To Wyoming State

Penitentiary

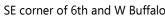
- Rawlins Uplift and Rawlins Red SE Corner of 4th and W Spruce
- Continental Divide Trail NW corner of 3rd and W Pine

Railroad and Rawlins Spring 100-198 4th St.

Piora and Fauna

b Historic Preservation NE corner of 6th and W Cedar





(287



#3 TravelStorys Tour

Download the free TravelStorys app and listen to engaging audio stories about Rawlins and Carbon County as you walk through downtown Rawlins.

- Wind and Energy Sources in Rawlins SW Corner of 3rd and W Cedar
 - SE Corner of 4th and W Cedar
- Museum NE corner of 5th and W Cedar
- Cattle Rustlers and Outlaws
- Old Pen Corner of 5th St. & W Spruce

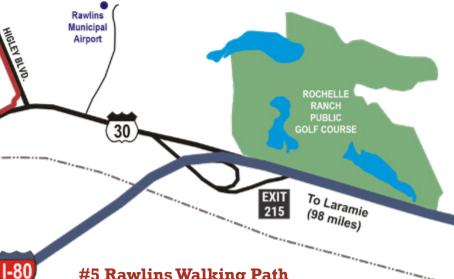


Rawlins Walking Path Continental Divide Trail **Rawlins Interpretive Trail**

#4 Downtown Art Tour

Enjoy locally created murals that highlight the history and natural beauty of Carbon County and southcentral Wyoming.

- 1 Thomas Edison North side E Cedar between Colorado St. & Utah St.
- **2** Washington Street Gallery SW Corner of E Front St. & Washington St.
- **3** Historic Downtown SW corner of 2nd & Cedar St.
- **4** Navigation-Hawks SE Corner of 4th & Cedar St.
- 5 Desert Dust 116 4th St.
- 6 Big Nose George 400 W Front St. (East side)
- 7 Train Platform 400 W Front St. (West side)
- 8 Sheep Wagon 400 W Front St.
- 9 Antolik SE Corner of 5th & Cedar
- 10 Cattle Kate 522 W Buffalo St.
- **11** Boots NE Corner of 5th & Buffalo
- 12 Aspen Alley 500 W Walnut St. (at Wyoming Frontier Prison)
- 13 Wildflower Walkabout 415 W Buffalo St.
- **14** Scoggins Collection 220 4th St. (inside Bank)
- 15 Mormon Trail 221 3rd St.



#5 Rawlins Walking Path 7.5 mile loop - (solid red line)

Walk along a paved path that loops around Rawlins. Restrooms and water are available at the Memorial Sports Complex, Bolten Park and 4th & Front Street.

CARBON COUNTY TRAVEL ITINERARIES

SNOWY RANGE SCENIC BYWAY TOUR

Highway 130 to Encampment & Saratoga

TRIP HIGHLIGHTS

- Take a scenic drive through the **Medicine Bow National Forest** to see some of the most breathtaking and easily accessible peaks in the Rocky Mountains, including famed **Medicine Bow Peak** at 12,013 feet.
- Walk among 15 historic buildings dating back to the early 1890's to 1920 at the **Grand Encampment Museum**.
- Soak in Saratoga's natural **mineral hot spring "Hobo Pools"**.
- Tour the **Saratoga Museum** which is housed in the original 1915 Saratoga-Encampment Railroad Depot.



- Visit the Saratoga Fish Hatchery.
- Spend free time in **downtown Saratoga**. Shop western stores, browse art galleries, enjoy ice cream and dine in some of the best restaurants in Carbon County.

Trip Sequence: From I-80 Exit 311, turn south and follow WY 130 west through Centennial, WY. Continue west through the Medicine Bow National Forest, stopping at the Libby Flats Observation Point and the west Lake Marie parking area for a short walk and to take photos. Continue on the scenic byway to the WY130/230 junction. At the junction, turn south toward Encampment. Tour the Grand Encampment Museum and stop for lunch. Then return to Hwy 230 and travel north to Saratoga. Plan to tour the Saratoga Museum, shop, dine, soak in the hot pools and stay overnight.

HISTORIC LINCOLN HIGHWAY TOUR

Highway 30 to Medicine Bow & Hanna; I-80 to Fort Steele, Sinclair & Rawlins

- TRIP HIGHLIGHTS
- The Fossil Cabin--a rare attraction built with dinosaur bones.
- Get a sense of the Old West through exhibits and railroad memorabilia at the **Medicine Bow Museum.**
- Step back in time at the Historic Virginian Hotel.
- Learn about underground coal mining in the Carbon and Hanna Basins at the **Hanna Basin Museum**.
- · Visit the Fort Steele State Historic Site.
- Tour the **Parco/Sinclair Museum** to learn about the building of the oil refinery.

- Take a guided tour of the **Wyoming Frontier Prison** to hear interesting stories of the inmates, prison life and punishment --from hangings to the gas chamber.
- View fascinating western exhibits and over 30,000 artifacts at the **Carbon County Museum**.
- Explore **Historic Downtown Rawlins**. Rich in 19th century architecture, downtown Rawlins has several unique shops and stores and boasts a great selection of restaurants.
- Enjoy **5 Walking Trails and Tours** that tell the story of Rawlins and the West through art murals and historic sites.

Trip Sequence: From I-80 Exit 310, turn north and follow WY 30 (Historic Lincoln Highway) west to Medicine Bow. Plan to take pictures at The Fossil Cabin, tour the Museum and eat lunch at the Virginian Hotel. Then continue west to Hanna and tour the Museum. Continue west to the WY30/I-80 junction. Follow I-80 west to tour Fort Steele (Exit 228) and the Parco/Sinclair Museum (Exit 219) before arriving in Rawlins. Explore downtown, shop, dine and stay overnight. In the morning, tour the Wyoming Frontier Prison and the Carbon County Museum.

BATTLE HIGHWAY SCENIC BYWAY TOUR

Highway 70 from Encampment to Savery & Baggs; Highway 789 & I-80 to Rawlins

TRIP HIGHLIGHTS

- Walk among 15 historic buildings dating back to the early 1890's to 1920 at the **Grand Encampment Museum.**
- Cross the Continental Divide at Battle Pass Summit, 9,955 feet in elevation.
- See the **Edison monument** and learn about his vacation to Carbon County in 1878.
- Wander through 15 historic buildings, including Jim Baker's cabin, at the Little Snake River Museum in Savery.
- Tour the **Outlaw Stop** and the **Mathews-Gaddis House** in Baggs--both places were frequented by Butch Cassidy and his infamous Wild Bunch.

Trip Sequence: After touring the Grand Encampment Museum, follow WY 70 (Battle Highway Scenic Byway) west to Baggs. Plan take pictures at the Battle Pass Summit and the Edision Monument and tour the Little Snake River Museum. Then continue west to Baggs for lunch and to tour the Outlaw Shop and Mathews-Gaddis House. Travel north on WY 789 to I-80 and follow I-80 east to Rawlins. Spend the afternoon touring the Wyoming Frontier Prison and the Carbon County Museum. Then plan to explore downtown, shop, dine and stay overnight.

BUS TOUR FRIENDLY HOTELS

BEST WESTERN COTTONTREE INN 307-324-2737

COMFORT INN & SUITES 307-324-3663

DAYS INN 307-621-9100 & 307-324-6615

> ECONO LODGE 307-324-2783

FAIRFIELD BY MARRIOT 307-328-5991

> HAMPTON INN 307-324-2320

HOLIDAY INN EXPRESS 307-324-3760

SARATOGA HOT SPRINGS RESORT 307-326-5261

ANNUAL SUMMER EVENTS

5k runs, Duathlon, Gravel Road Race Woodchoppers Jamboree Rodeos Concerts & Celebrations Cowboy Gathering Mountain Man Rendezvous King Coal Days Steinley Cup Microbrew Festival



VISITORS' COUNCIL PO Box 1017 • 508 W. Cedar St. Rawlins, WY 82301 800-228-3547 • 307-324-3020



Design by Cindy Loose, Visions In Progress (V. J. P.) Marketing, LLC 307-460-8502 © Copyright 2019, Carbon County Visitors Council. All rights reserved.